Upper Teanaway Subarea Initial Data Collection





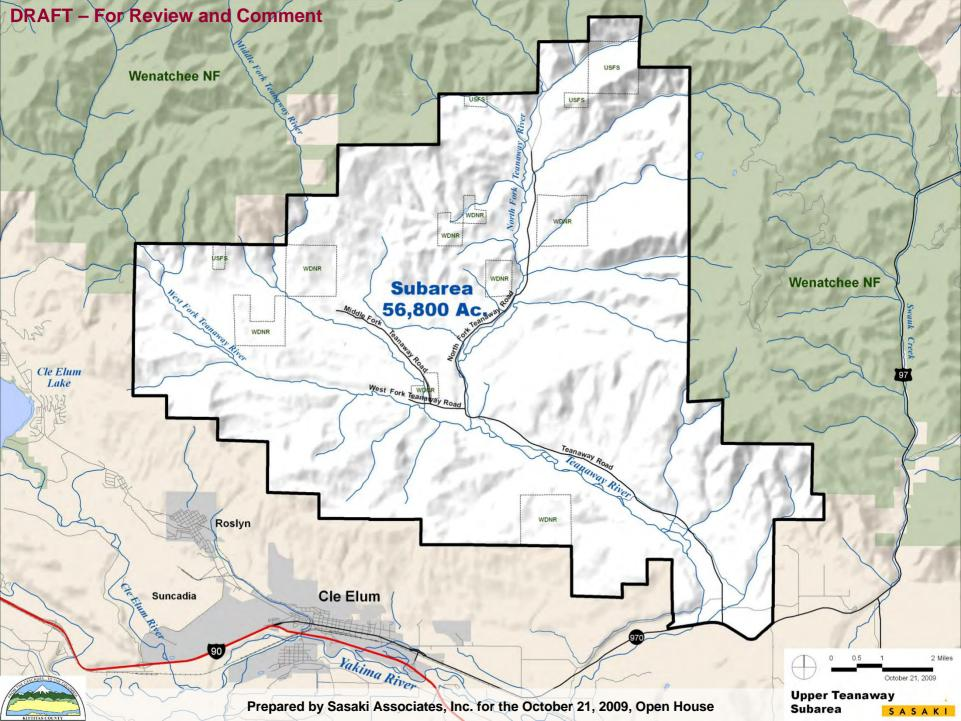


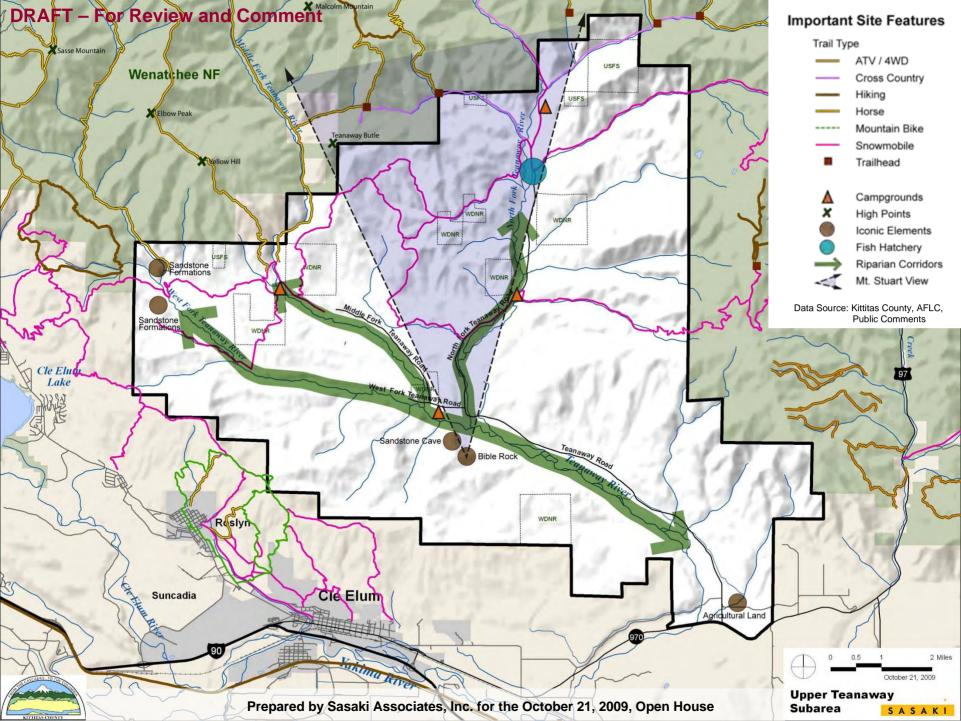
The purpose of this initial data collection is to identify a variety of existing conditions that should be considered in the subarea planning process to inform subsequent land use planning:

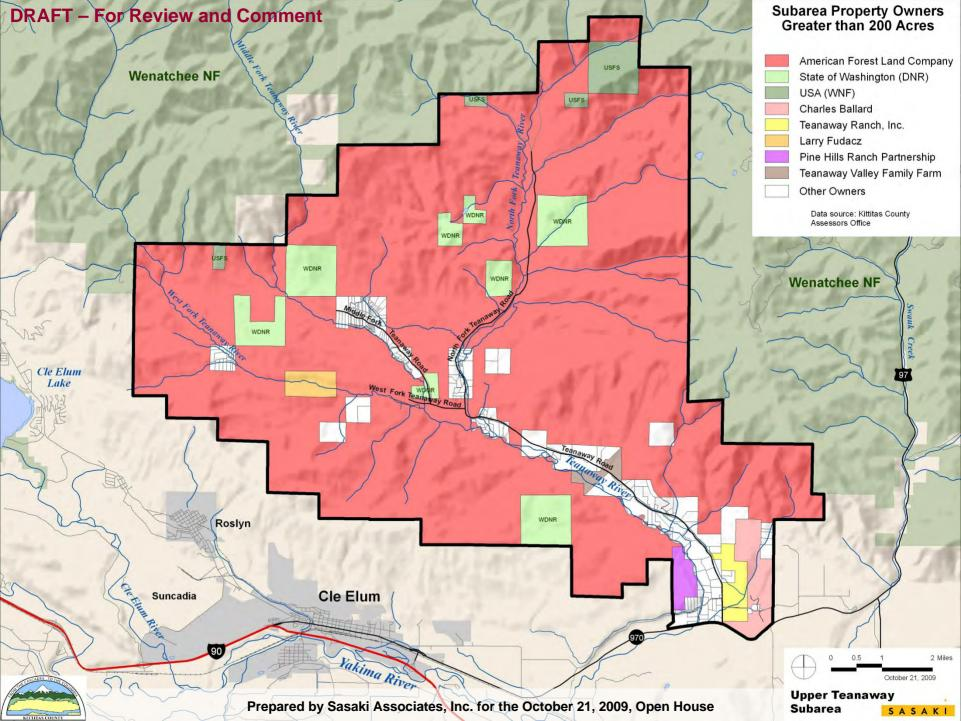
- Existing natural features
- Land use and zoning
- Roads and recreational trails
- Areas of ecological value

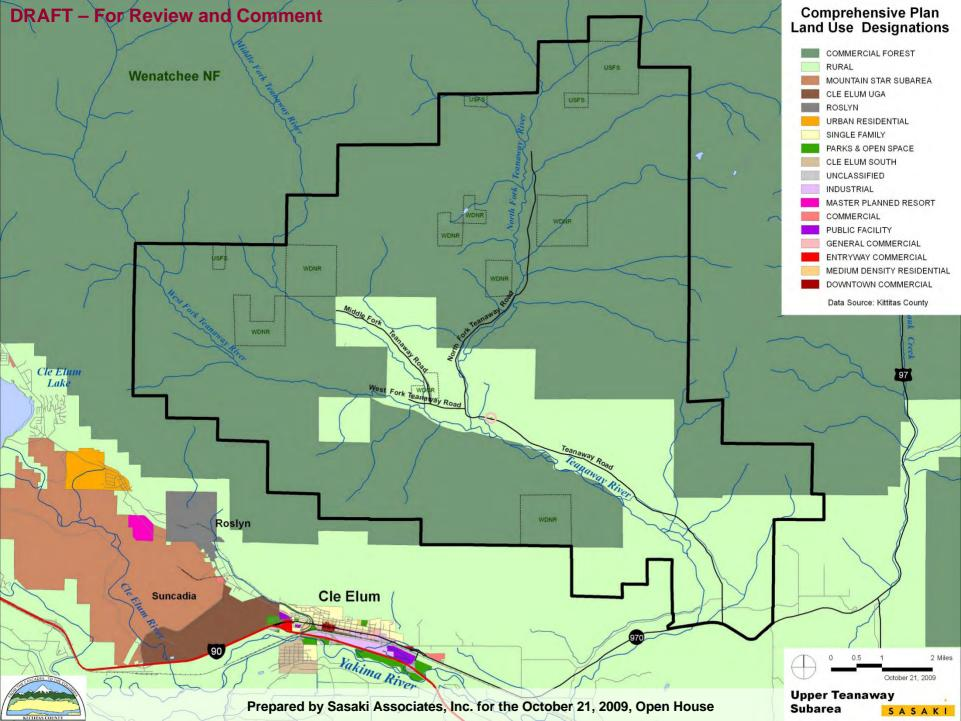


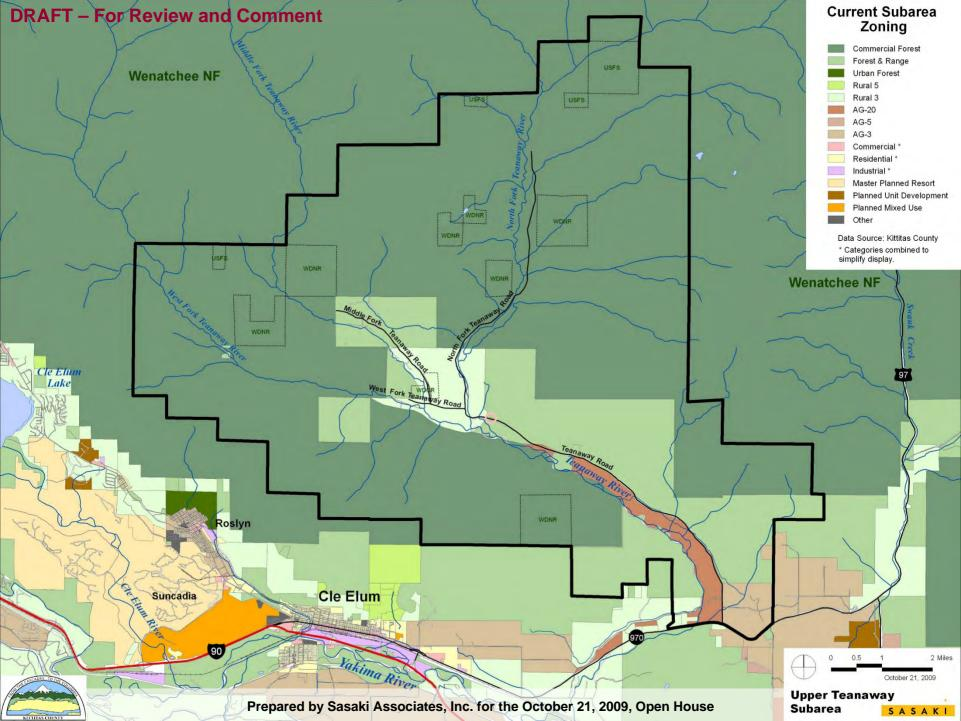


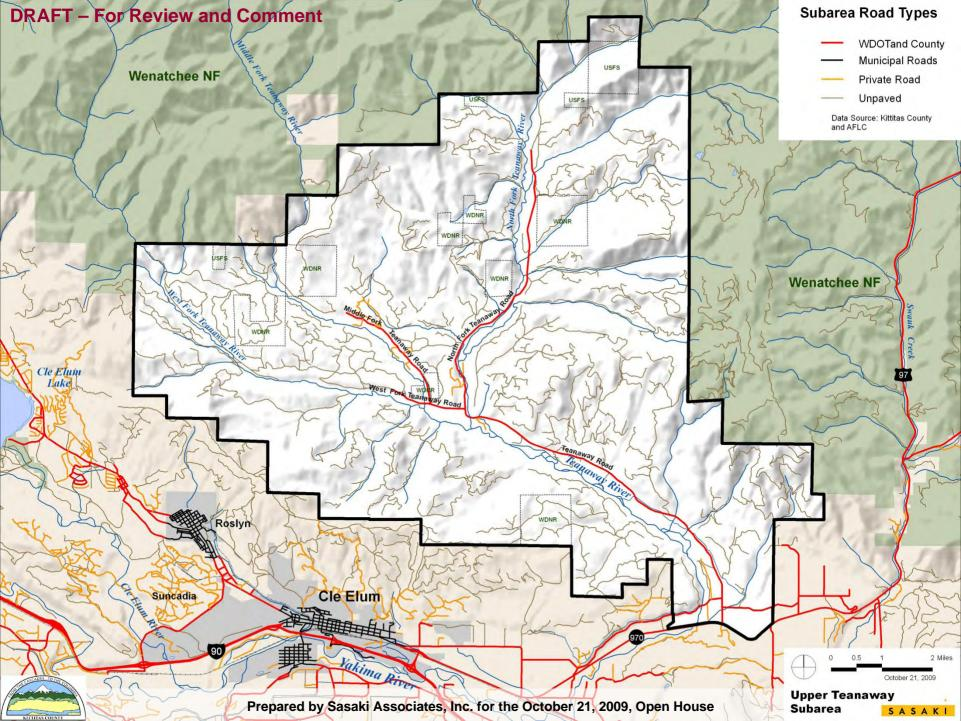


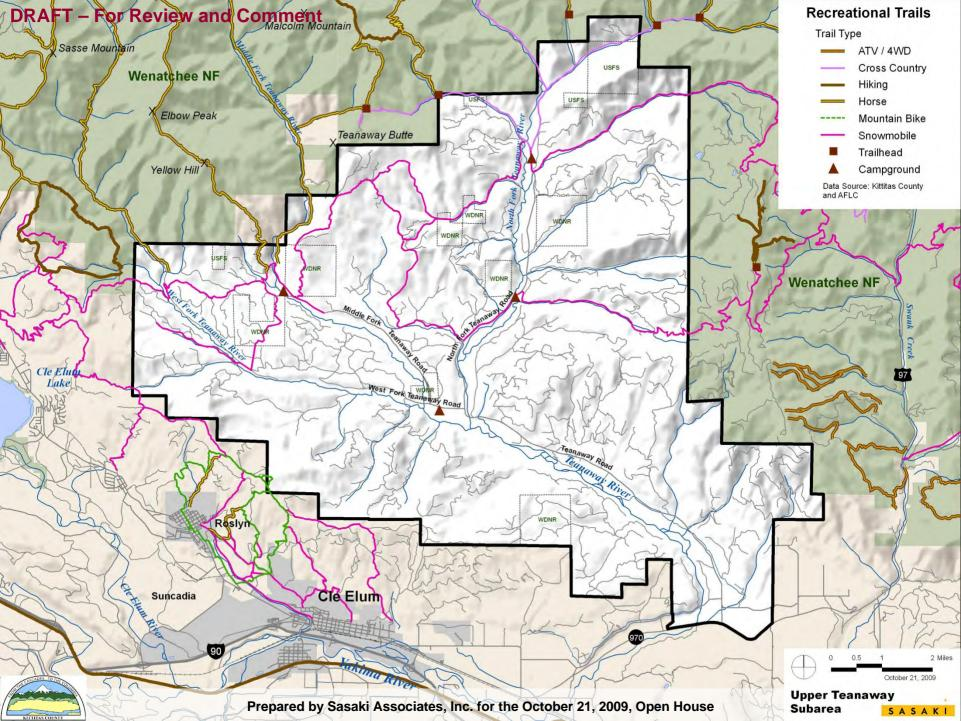








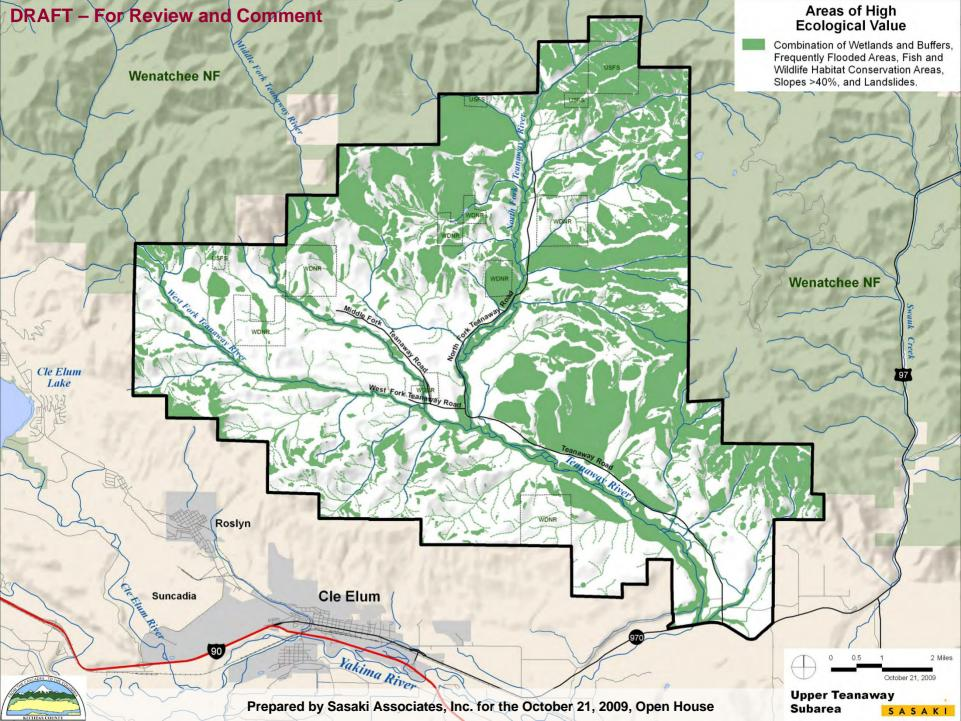




Areas of High Ecological Value



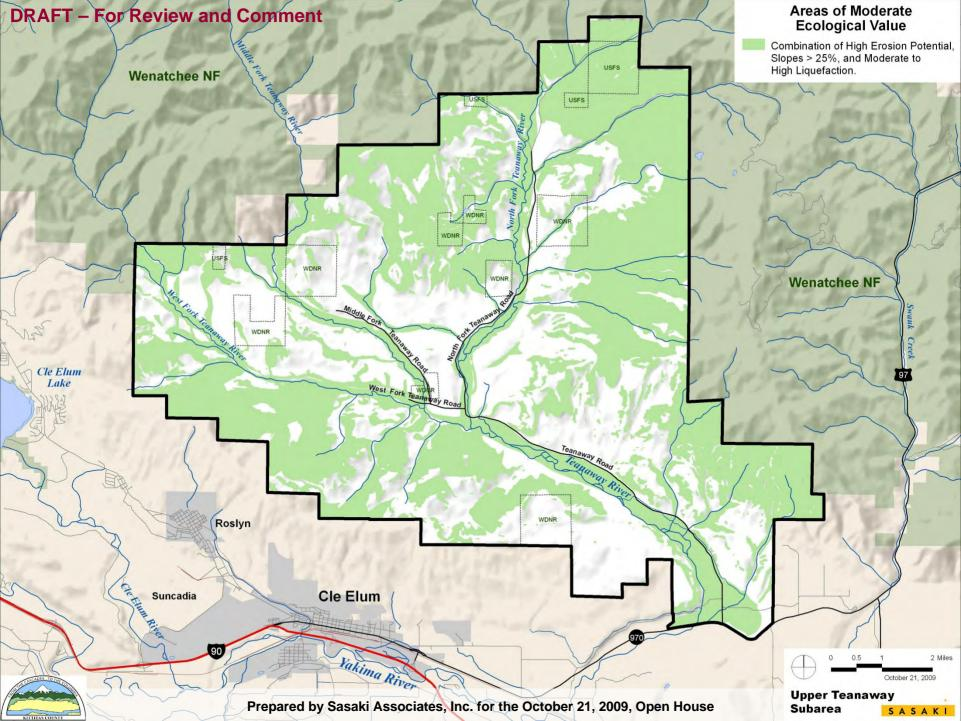


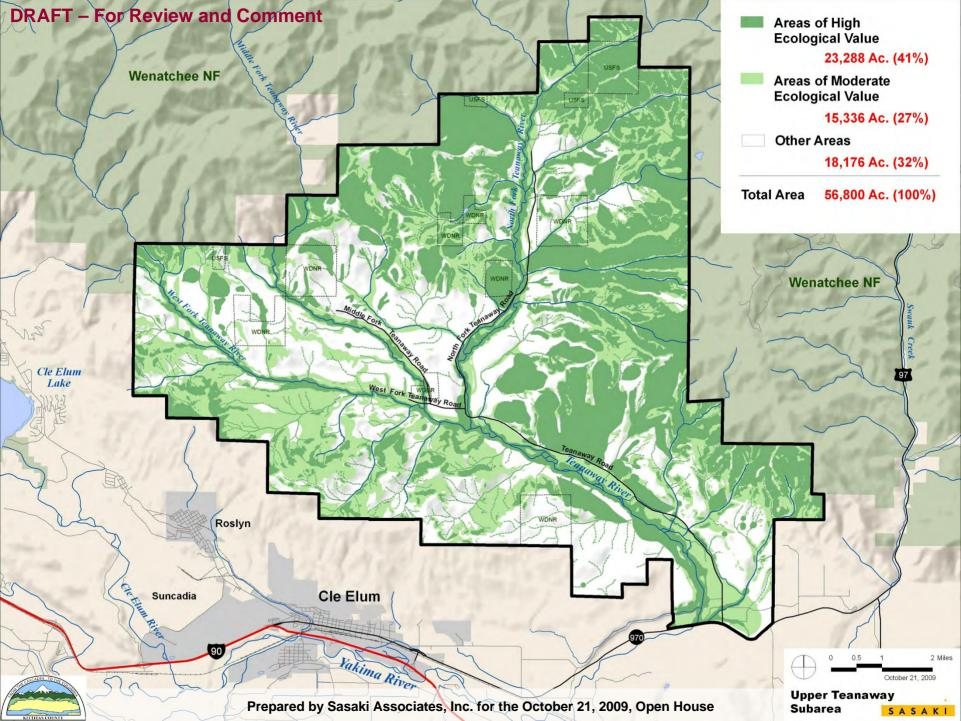


Areas of Moderate Ecological Value









Summary

The draft Upper Teanaway Subarea Initial Data Collection provides a "working" baseline of data, information and analyses that will inform the subarea planning process going forward.

Comments? Questions? Other data to include?



